
# WIN: 26576.00 - Mountain Division Trail

Westbrook & Windham, Maine

Public Meeting #1 May 31, 2023






## Introductions


- Jennie Franceschi City of Westbrook,
   Director of Planning and Code Enforcement
- Rebecca Spitella City of Westbrook, Senior Planner
- Mark Arienti Town of Windham, Town Engineer (Local Project Administrator)
- Amanda Lessard Town of Windham, Planning Director
- Gerald Dostie Maine DOT, Project Manager
- **Donald G. Ettinger Jr.** Gorrill Palmer, Principal
- Jared S. Winchenbach Gorrill Palmer,
   Project Manager













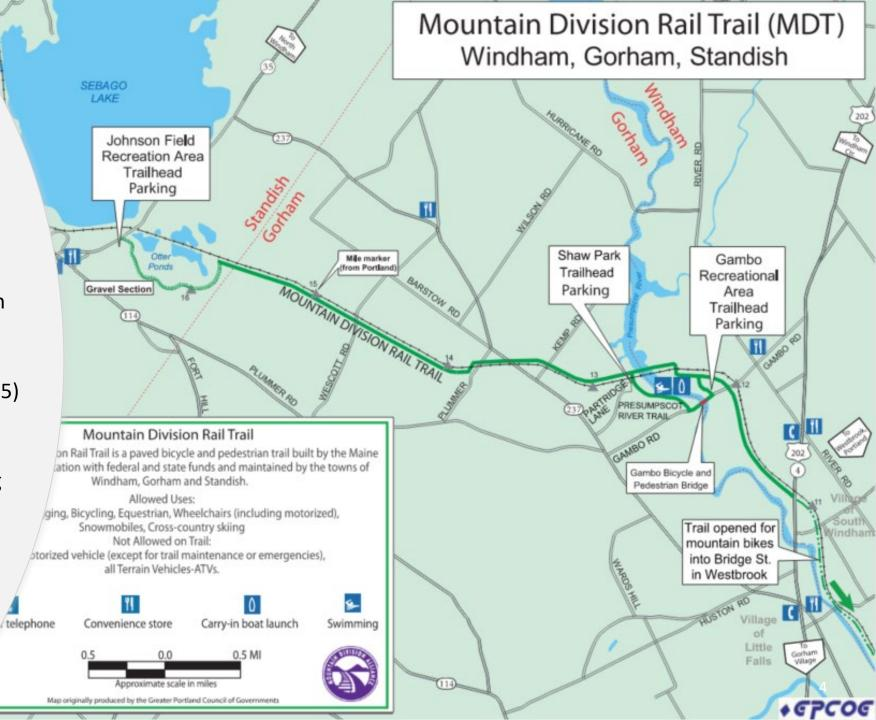




#### **Project History**



- Starts at Main Street (Route 202) in Windham
- Ends at Chadbourne Road (Route 35) in Standish
- Approximately 5.5 miles of existing trail network

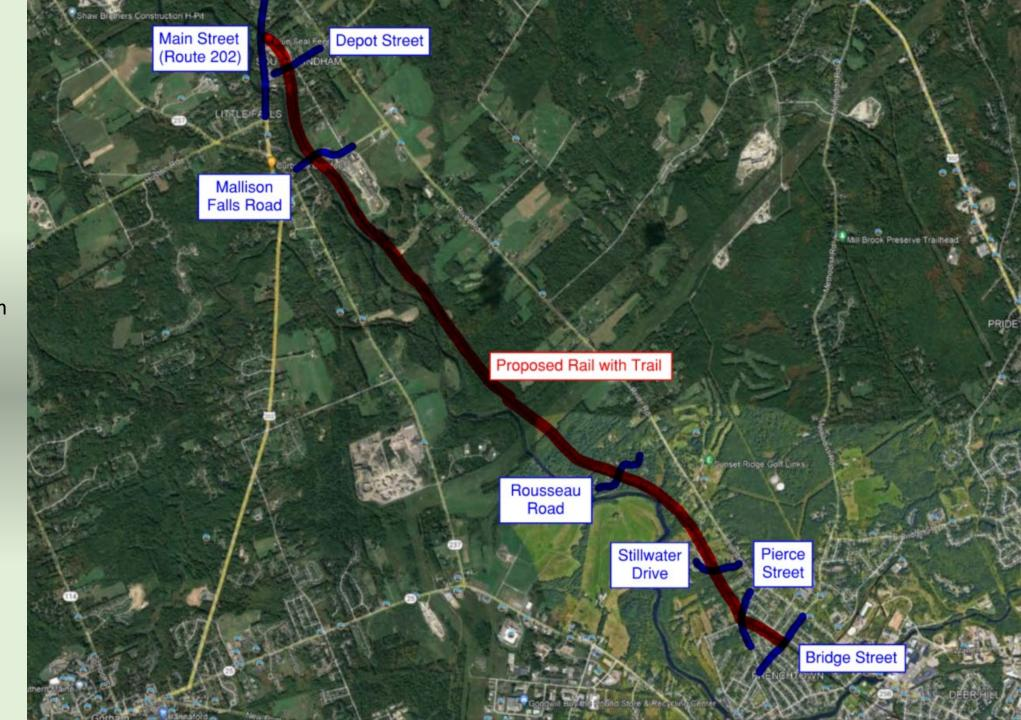


# Project Limits

- Starts at Bridge Street in Westbrook
- Ends at Main Street (Route 202) in Windham
- Approximately 5 miles in length

Westbrook: 1.25 miles

Windham: 3.75 miles



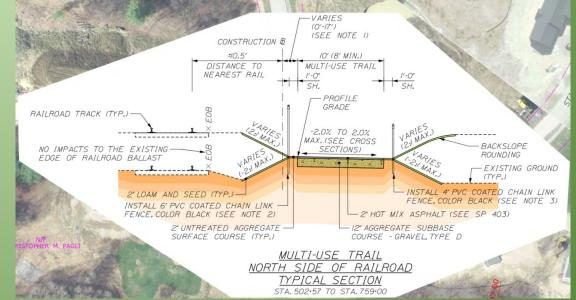


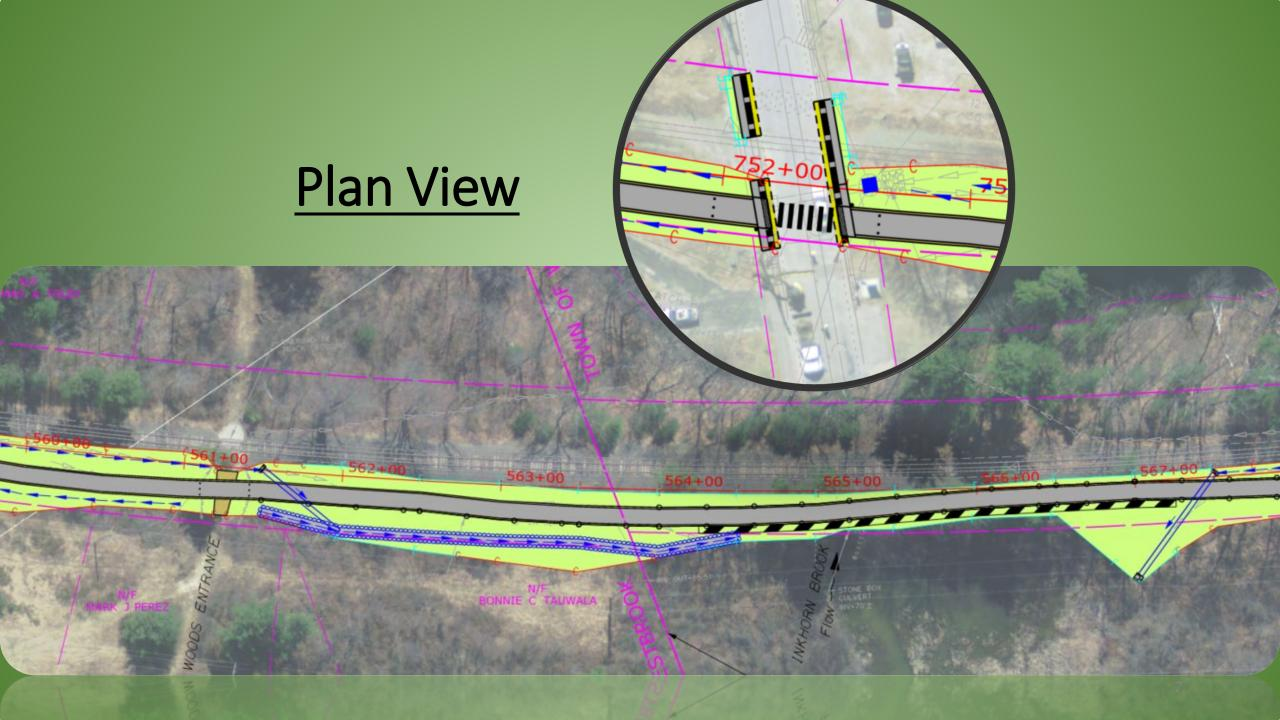




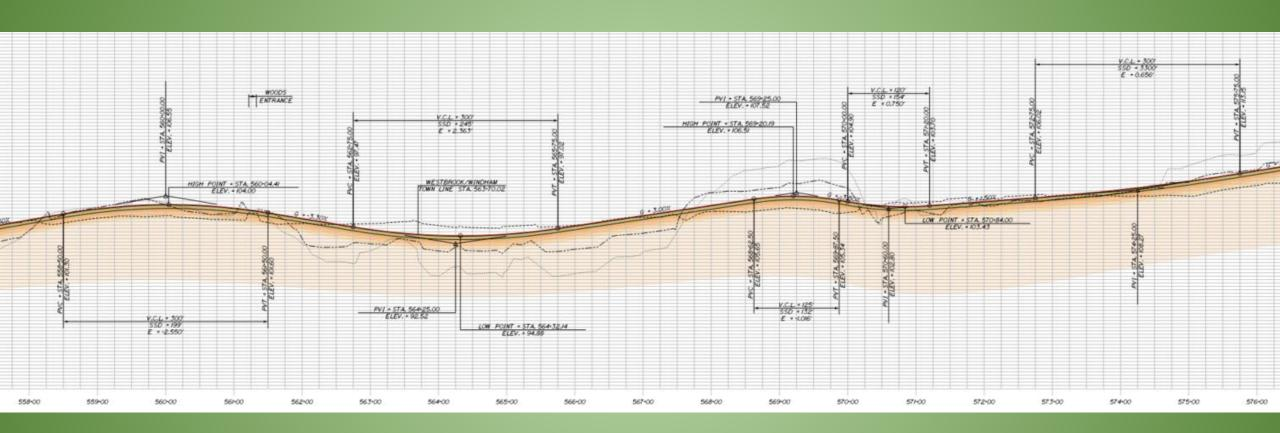
#### **Project Description**

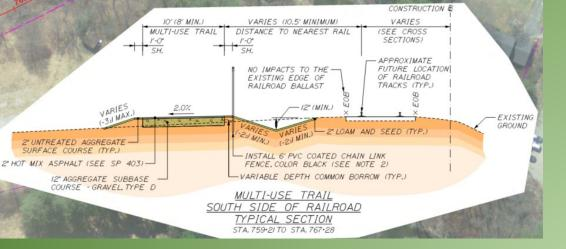
- 10' wide paved trail
- 1' gravel shoulder
- Similar in nature to the existing trail north of Main Street (see photos above)

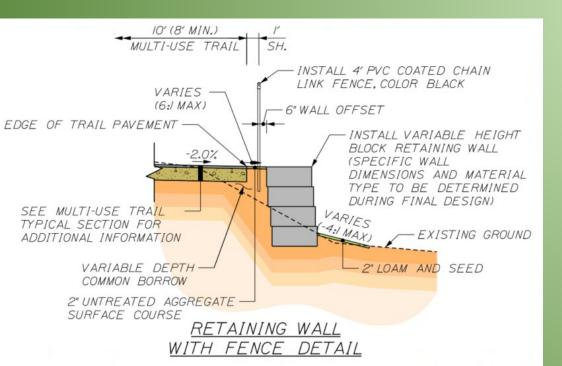




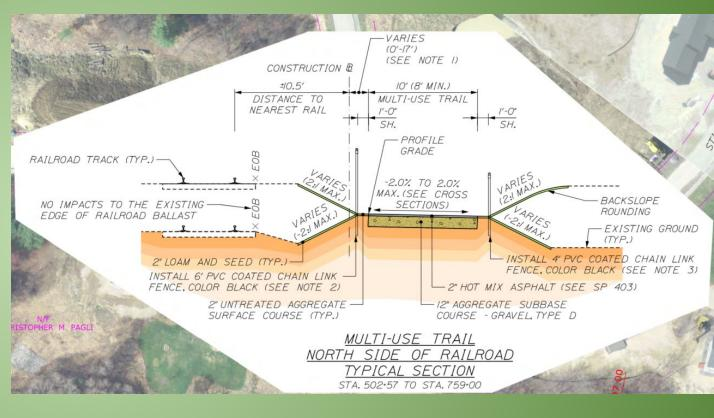
# <u>Profile</u>



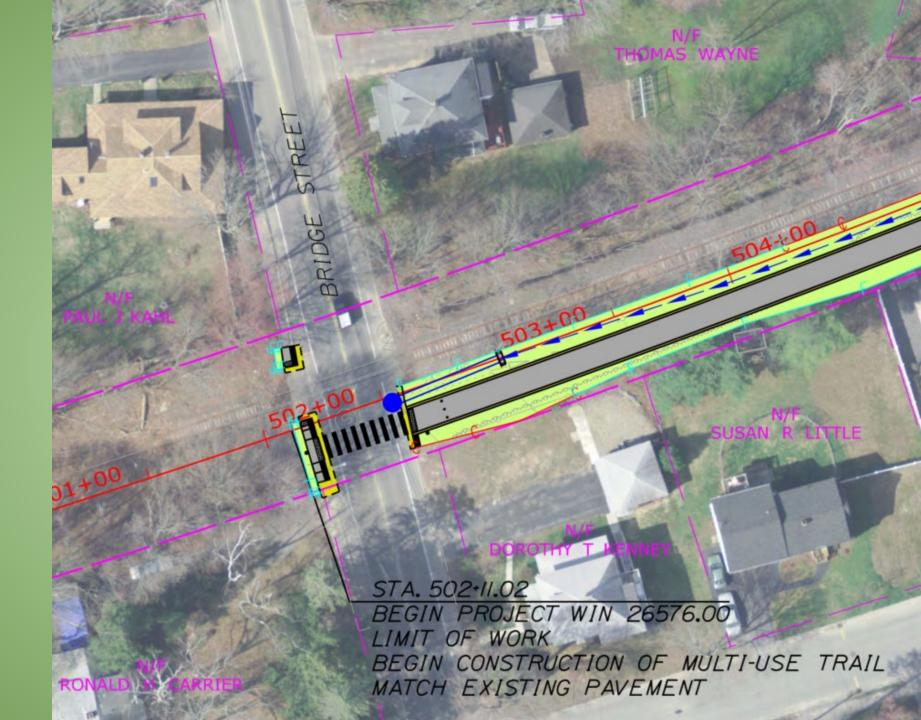




### Typical Sections



## **Bridge Street**



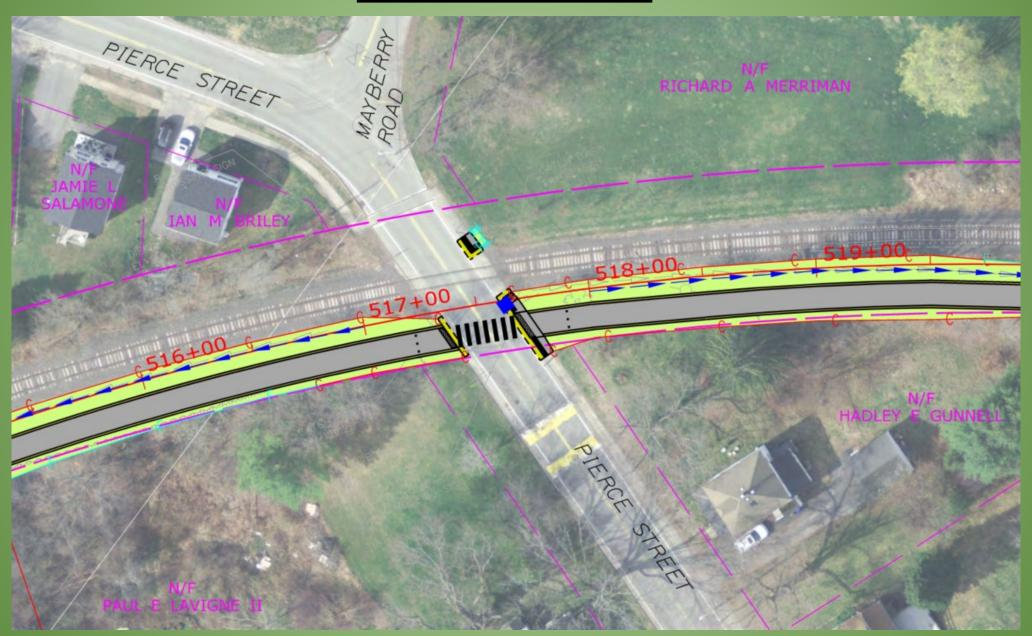
#### Section 1 – Bridge Street to Pierce Street

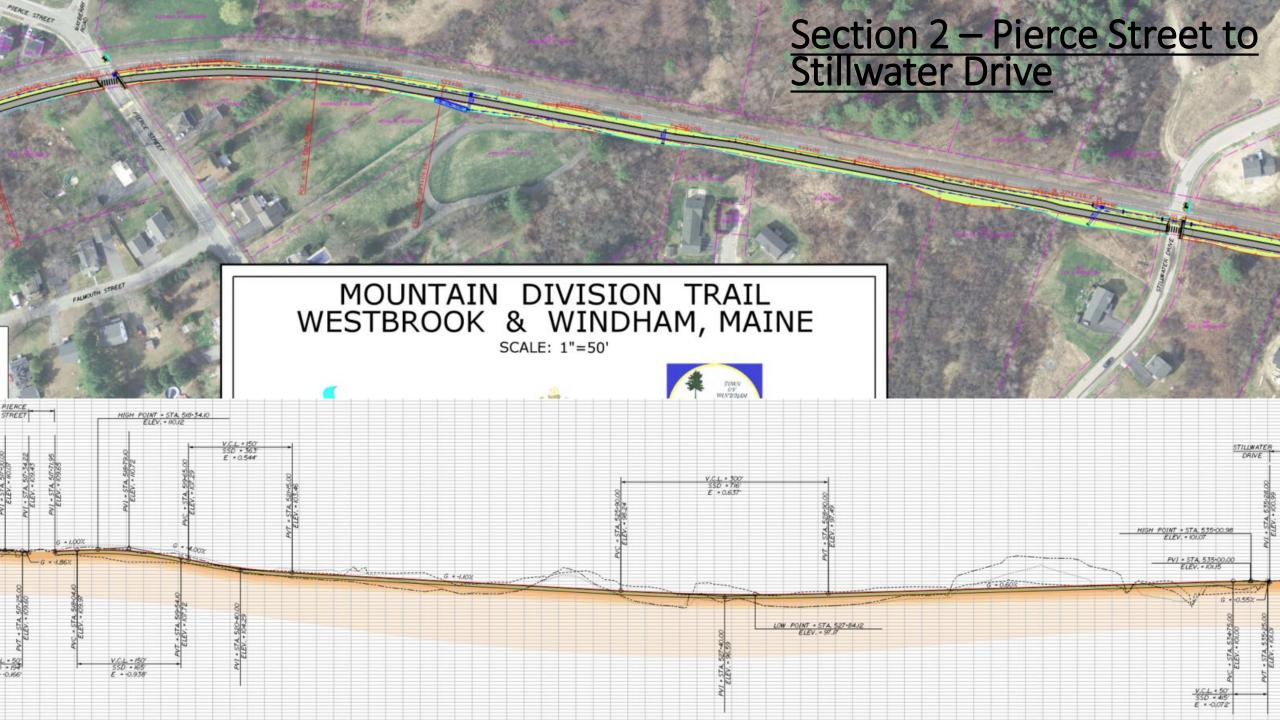


# Section 1 – Bridge Street to Pierce Street Profile

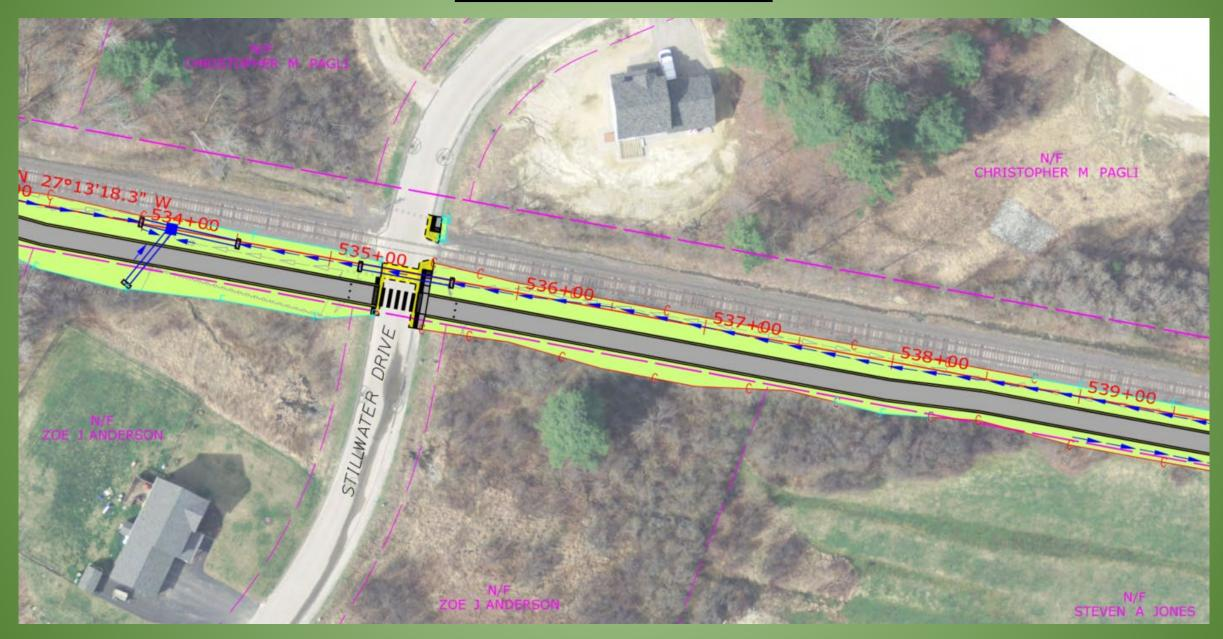


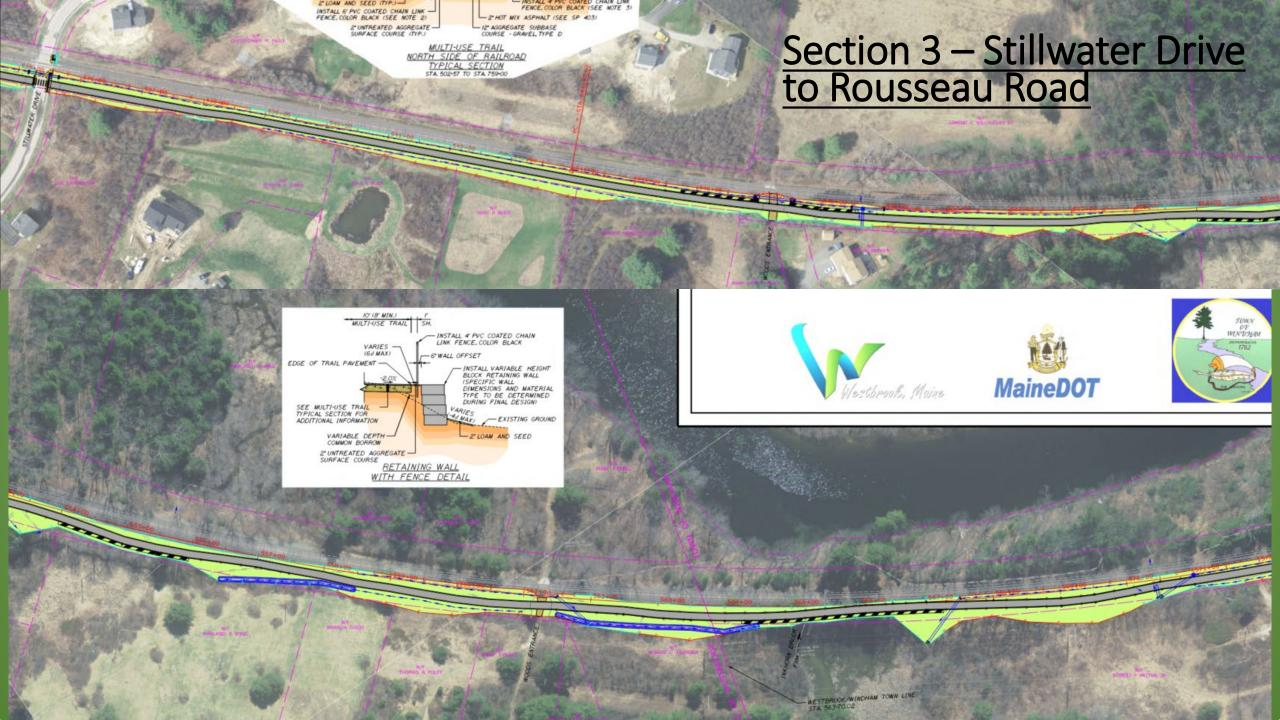
#### Pierce Street





#### Stillwater Drive





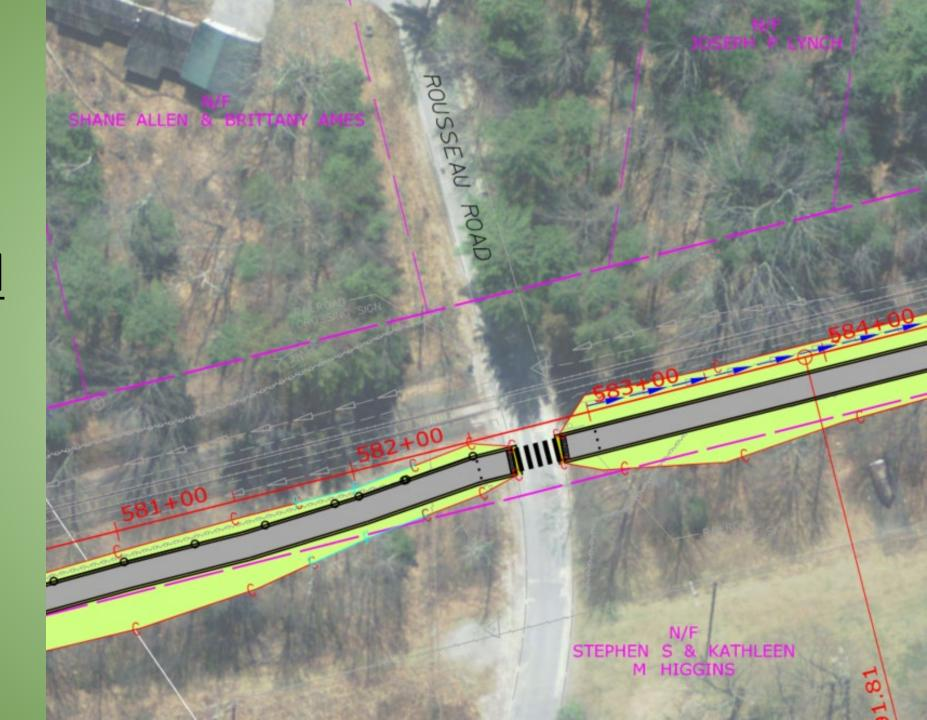
#### Section 3 – Stillwater Drive to Rousseau Road




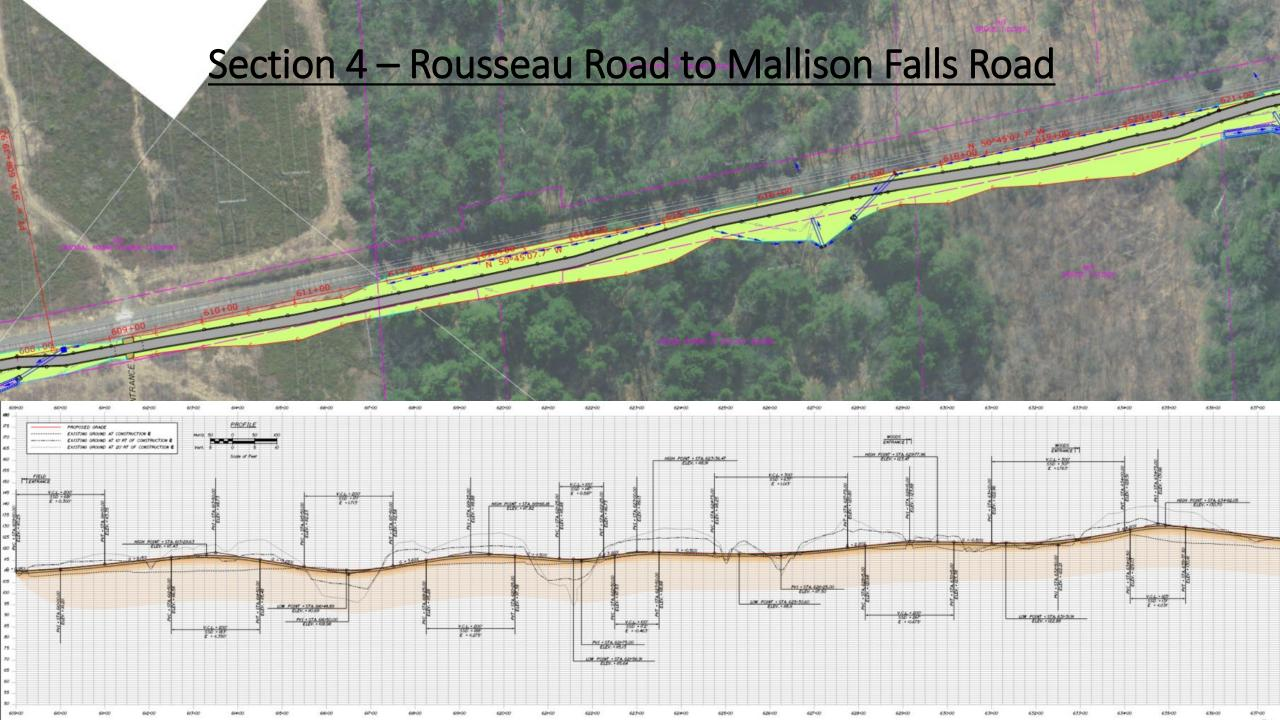
#### Section 3 – Stillwater Drive to Rousseau Road Profile



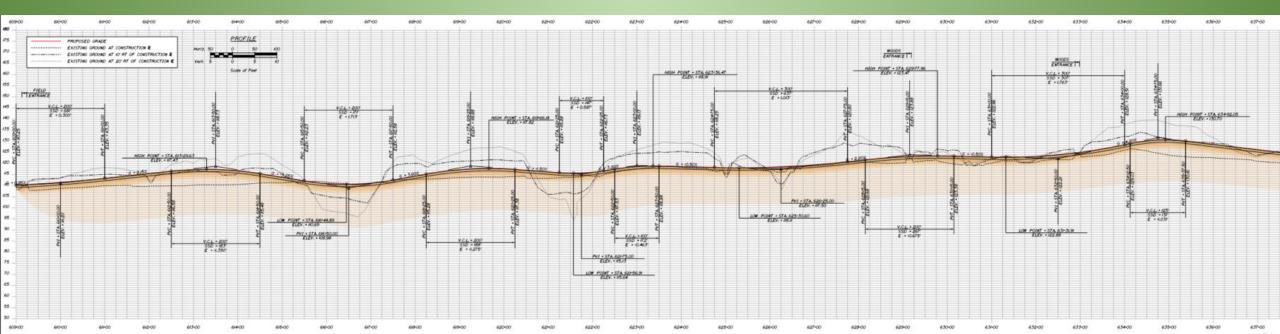
### Rousseau Road




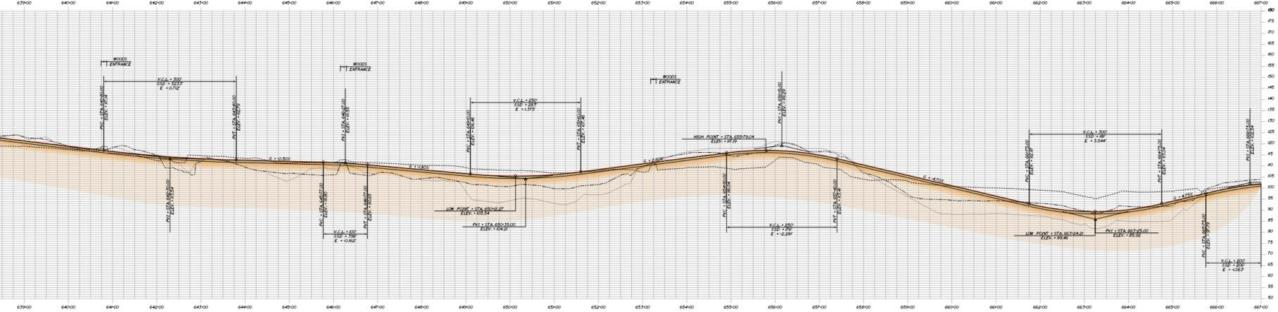


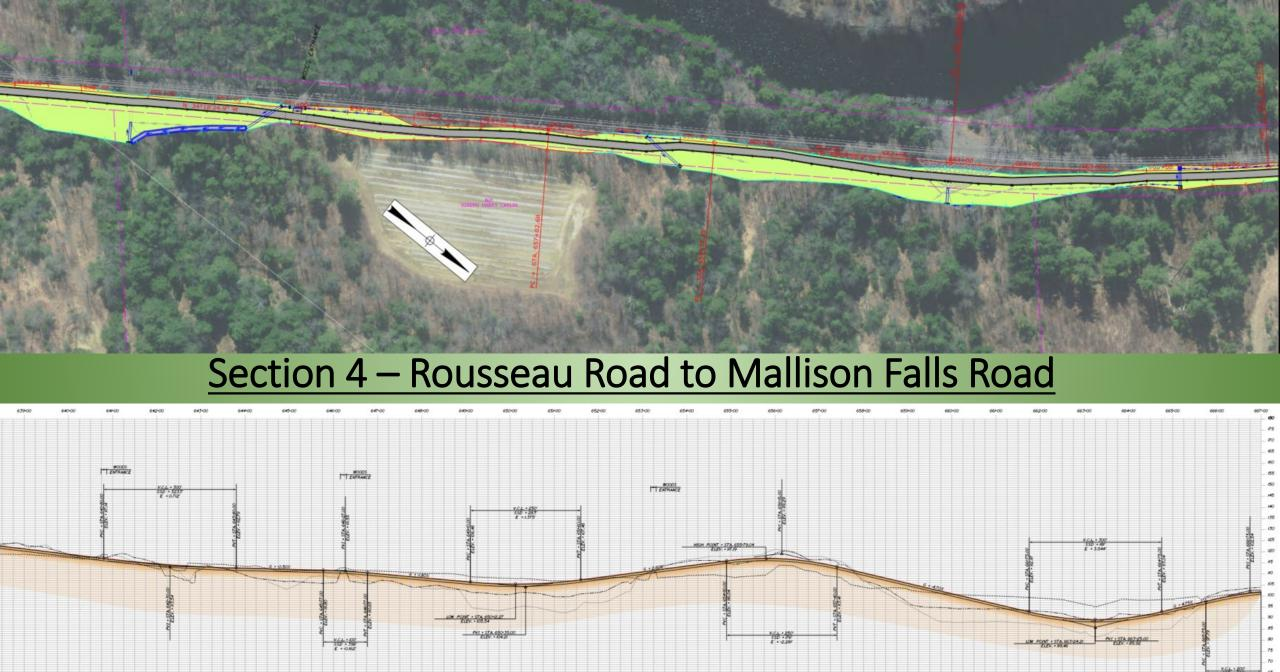


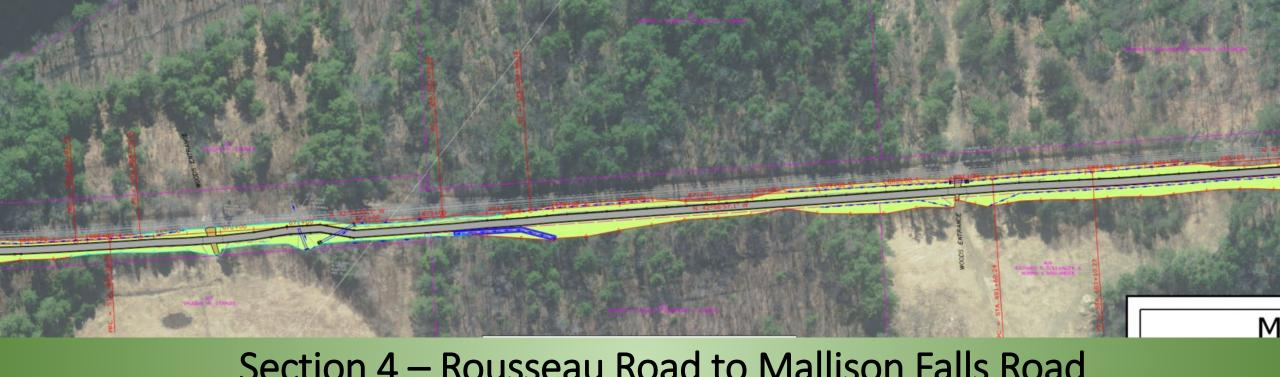


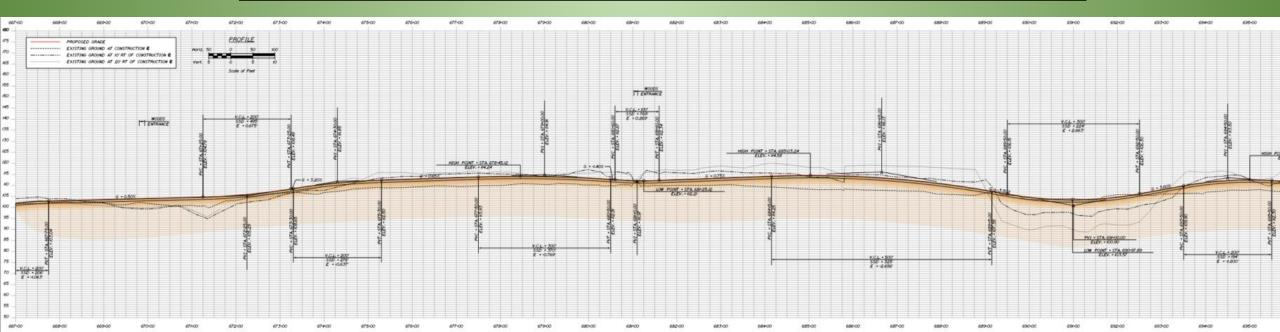




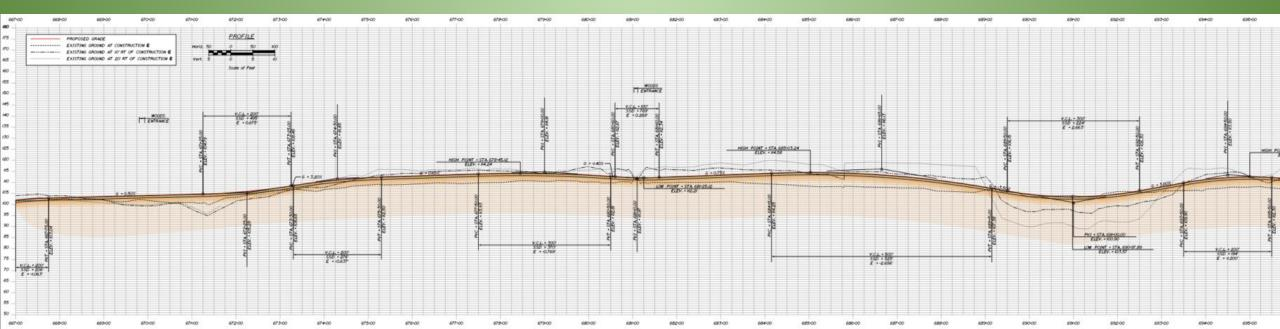
















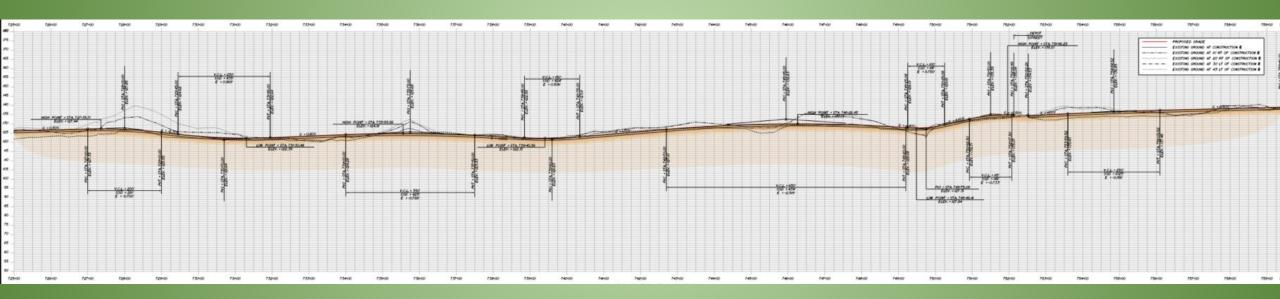
## Mallison Falls Road







# <u>Section 5 – Mallison Falls Road to Depot Street</u> <u>Profile</u>



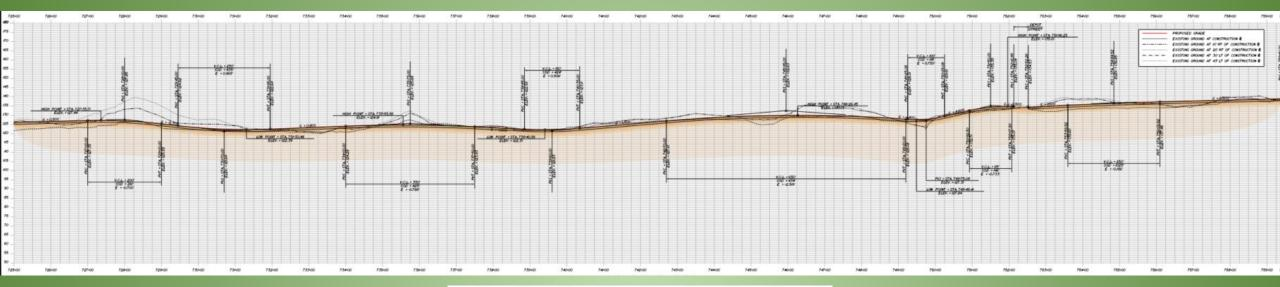
# DEPOT N/F & J DEPOT STREET LLC N/F MARY ELLEN MONTANEZ 752+00 ONTANEZ

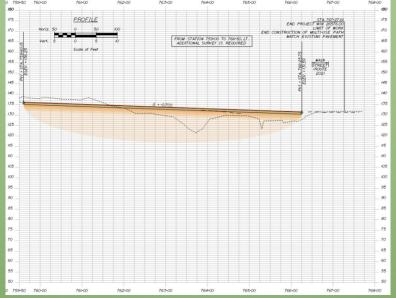
## Depot Street

#### <u>Section 6 – Depot Street to Main Street (Route 202)</u>

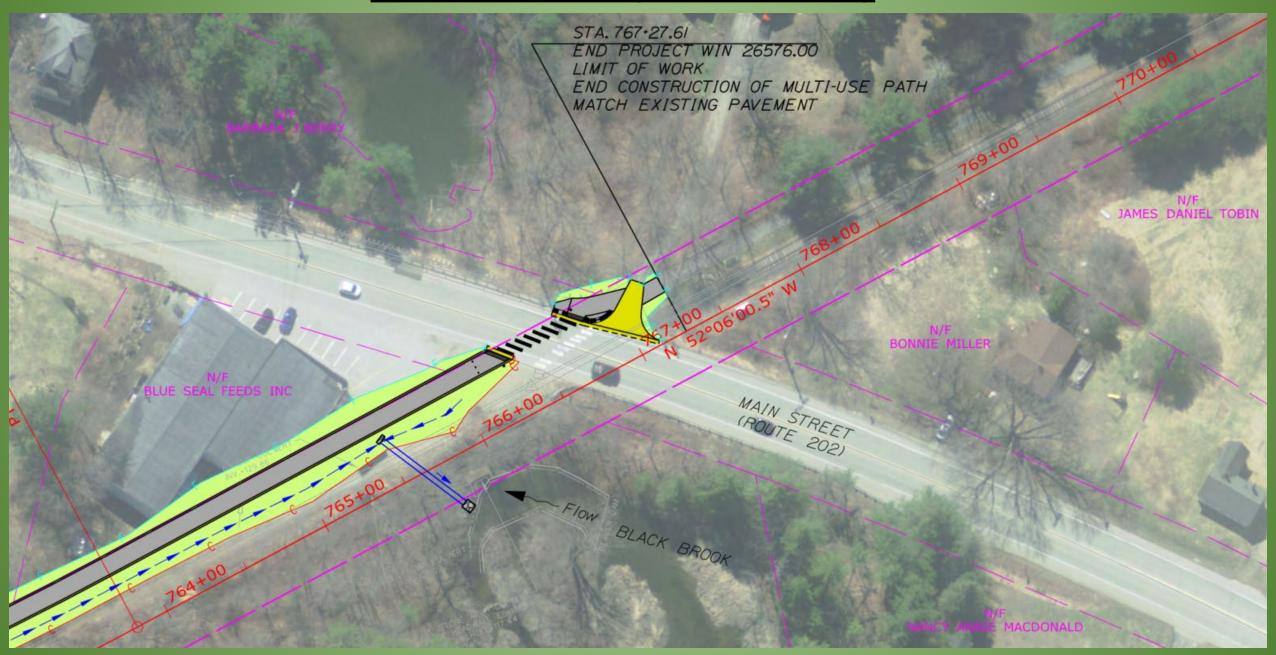


# <u>Section 6 – Depot Street to Main Street (Route 202)</u> <u>Profile</u>





## Main Street (Route 202)





Drainage

(Colley Wright Brook)

# Looking Ahead

- Utility Coordination
- Environmental Coordination
- Timeline
- Cost

